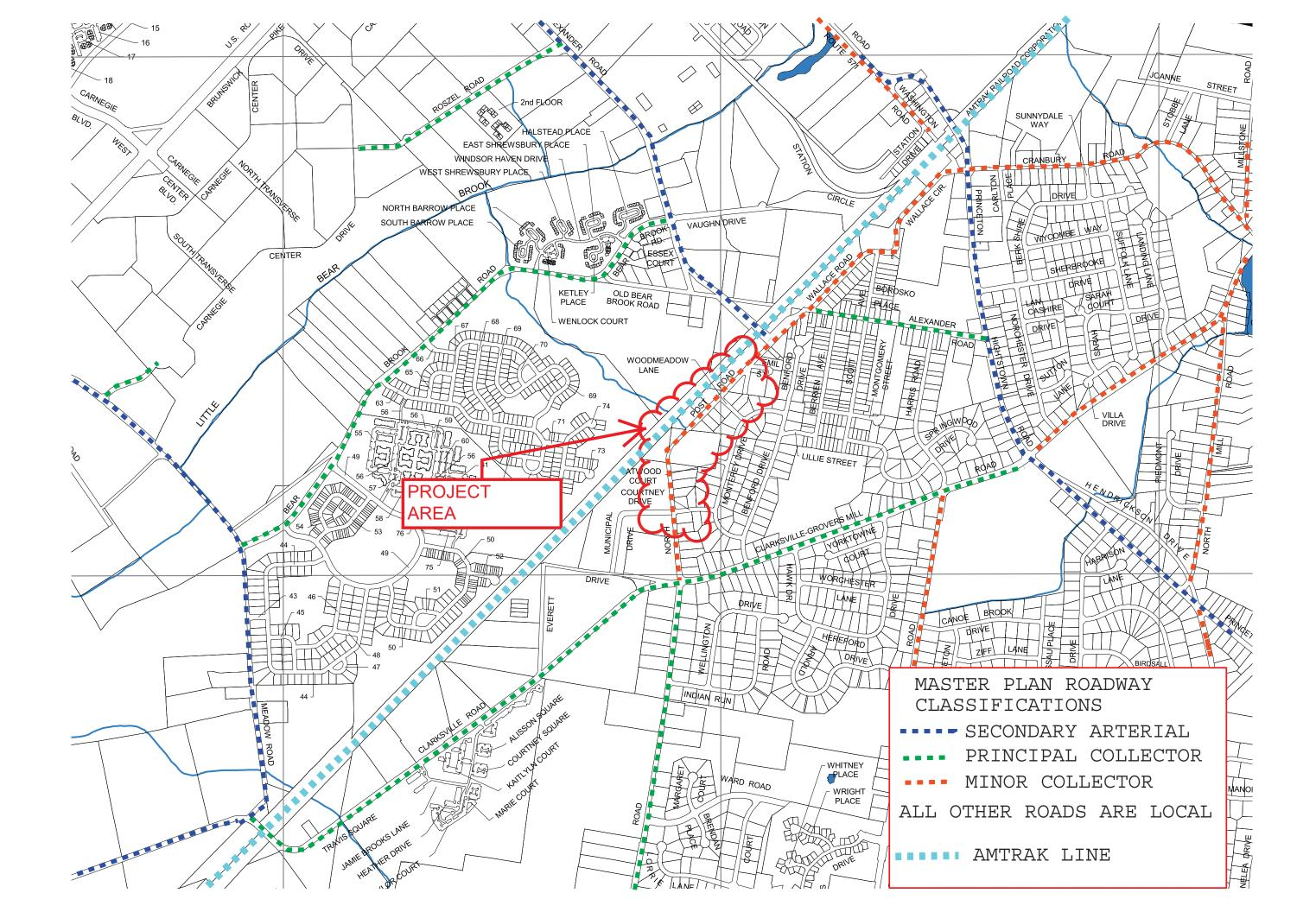
NORTH POST ROAD WIDENING PROJECT

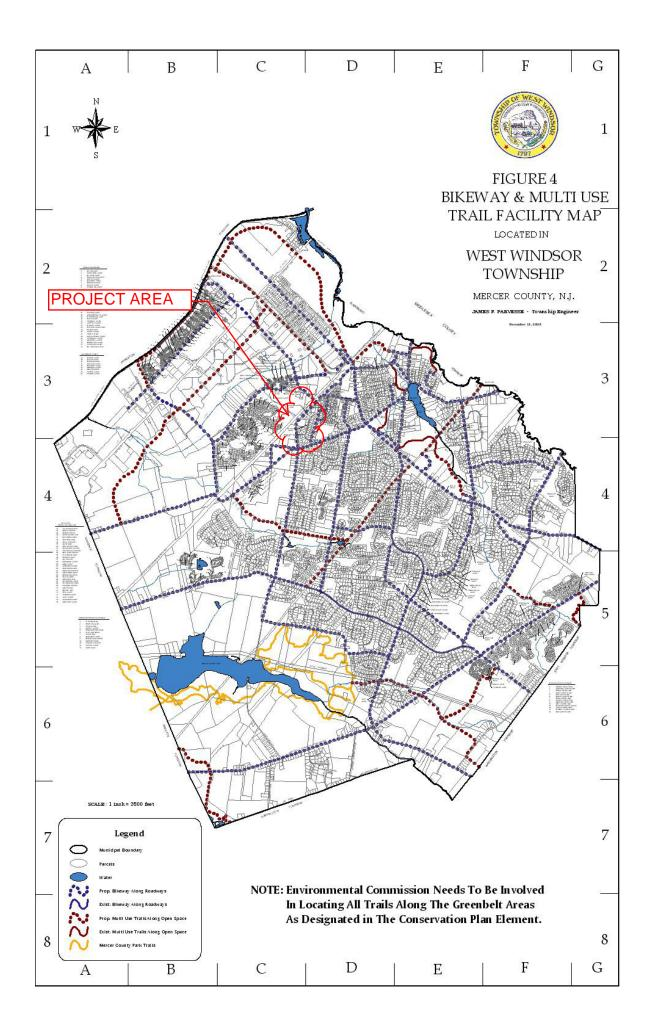
West Windsor Township 271 Clarksville Road West Windsor, NJ 08550 A LT97

June 24, 2015

Dept. of Community Development Division of Engineering 609-799-9396







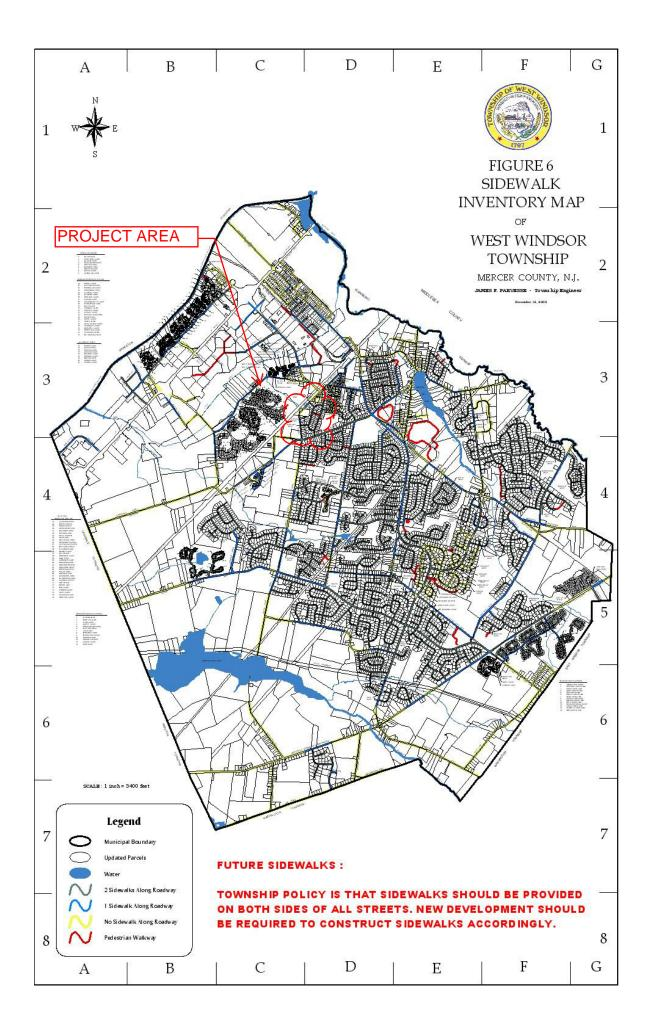


Table V-3

West Windsor Capital Improvement Plan 2008-2012

Improvement	Location	Improvement	Improvement Description
Number		Type	
C-1	North Post Rd at curve	Roadway	Realign, curb, sidewalk
C-2	Alexander Rd / N Post Rd / Wallace Dr	Intersection and Roadway	Realign, widen for turn lanes, curb, sidewalk as needed to service new bridge over the railroad
C-3	Alexander Rd railroad bridge	Roadway	Replace at current location, realign, and widen for two lanes, turn lanes, shoulders, sidewalk, and bike path
C-4	Alexander Rd (E of Railroad)	Roadway	Traffic calming and pedestrian crossings
C-5	Alexander Rd (W of railroad)	Roadway	Widening, curb, drainage, sidewalk
C-6	Route 571 (W of Clarksville)	Roadway	Widening to 60 feet: two lanes, center left turn lane, center median, shoulders, curbs, drainage
C-7	Clarksville Rd / Quakerbridge Rd	Intersection	Widen for turn lanes, revise traffic signal
C-8	Clarksville Rd (North of N Post Rd)	Roadway	Curbs, drainage, sidewalk, pedestrian crossings
C-9	Clarksville Rd / Penn Lyle Rd	Intersection	Improve pedestrian crossings
C-10	Clarksville Rd / Route 571	Intersection	Widen for turn lanes, curbs, drainage, sidewalk
C-11	Route 571 (E of Clarksville Rd)	Roadway	Widening, curbs, drainage, sidewalk
C-12	Route 571 / South Mill Rd	Intersection	Widen for turn lanes, curbs, sidewalk, revise traffic signal timing
C-I3	Village Rd / New Village Rd	Intersection	Widening for turn lanes, curb, sidewalk
C-14	Route 571 – Bridge over railroad	Roadway	Restripe to 4 lanes, revise median; coordinate with the Penns Neck Bypass
C-15	Alexander Rd / Route 571	Intersection	Widen for turn lanes, curbs, sidewalk, modify traffic signal
C-16	Cranbury Neck Rd / Route 571	Intersection	Widen for turn lanes, curbs, sidewalk, traffic signal timing revisions; coordinate with the Penns Neck Bypass



Project C-1

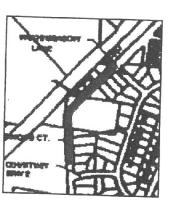
Location

North Post Road North of Courtney Drive to Woodmeadow Lane

Type: Roadway

Description:

- Realign curve
- lanes / shoulders
- Construct sidewalk

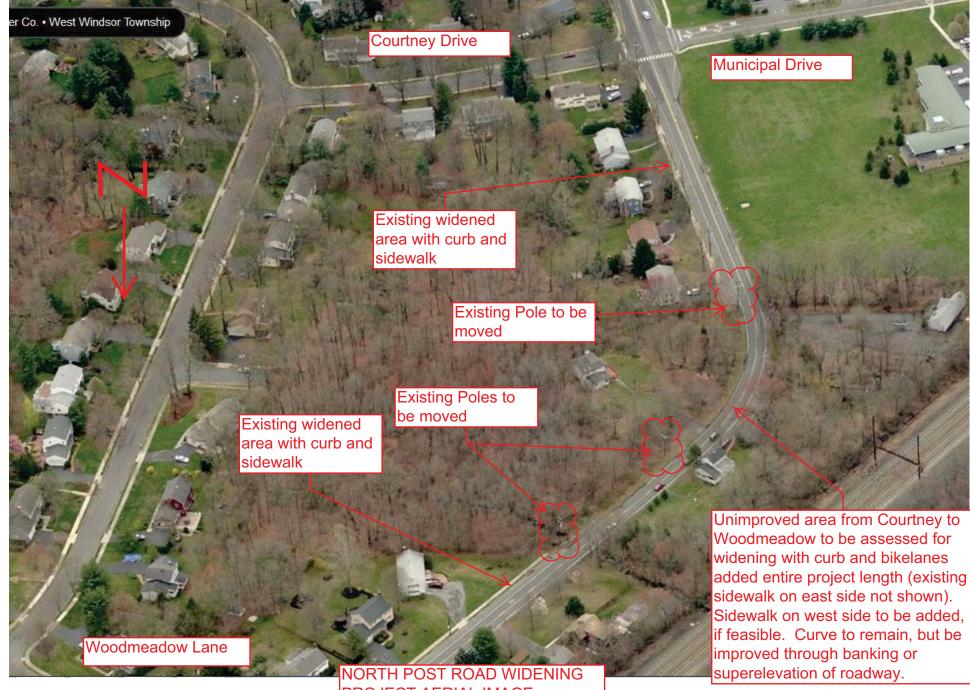


Township of West Windsor Urbitran Associates

Reconstruct to 36 feet for 2 lanes and bike

CIRCULATION ELEMENT OF THE MASTER PLAN CAPITAL IMPROVEMENT PROGRAM





NORTH POST ROAD WIDENING PROJECT AERIAL IMAGE w/ DETAILS

North Post Road Widening Project

You may submit comments on the project. Request all comments be submitted by Friday, July 10^{th.}

Comment form at presentation, or submit comments by email to:

<u>WWT@WESTWINDSORTWP.COM</u> using the subject line "North Post Road Comments"

Engineering Division phone #: 609-799-9396