Public Information Meeting

Cranbury Road(CR 615) Area Bicycle and Pedestrian Mobility Alternatives Study Township of West Windsor, NJ

Presented by:



The Louis Berger Group, Inc.

In Association with:



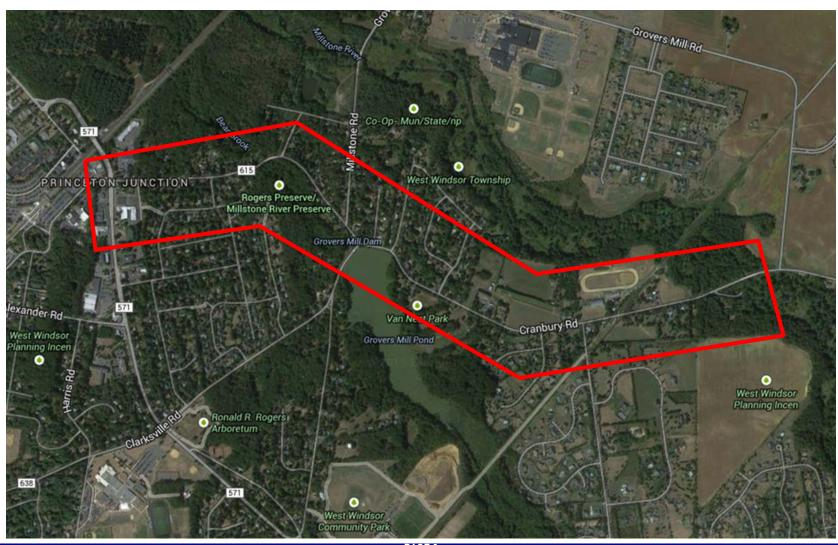
Mercer County Engineering



Purpose of Meeting

- Project Overview
- Key Dates
- Preliminary Mapping
- Study Area Constraints
- Conceptual Alternatives

Project Area



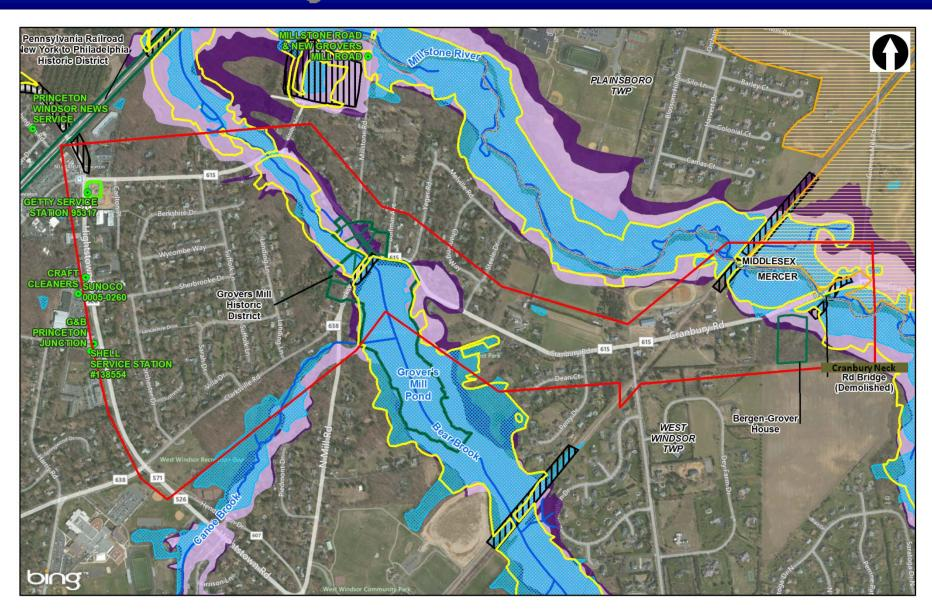
Project Work Tasks

- Task 1
 - Survey of Roadway Corridor
 - Tree Survey
- Task 2
 - Constraints Analysis
 - Existing Planned Improvements
- Task 3
 - Concept Development
 - Recommendations
- Task 4
 - Public Involvement
 - Project Team Meetings

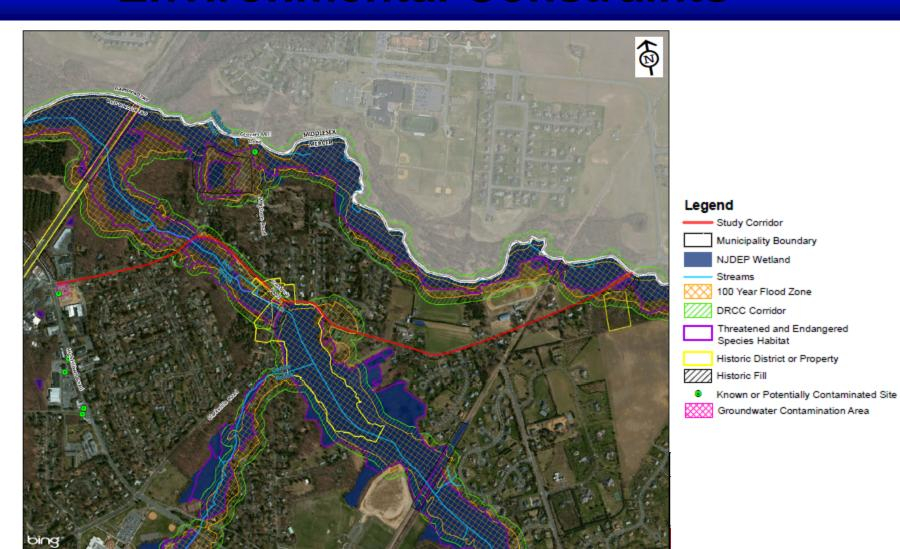
Survey of Roadway Corridor



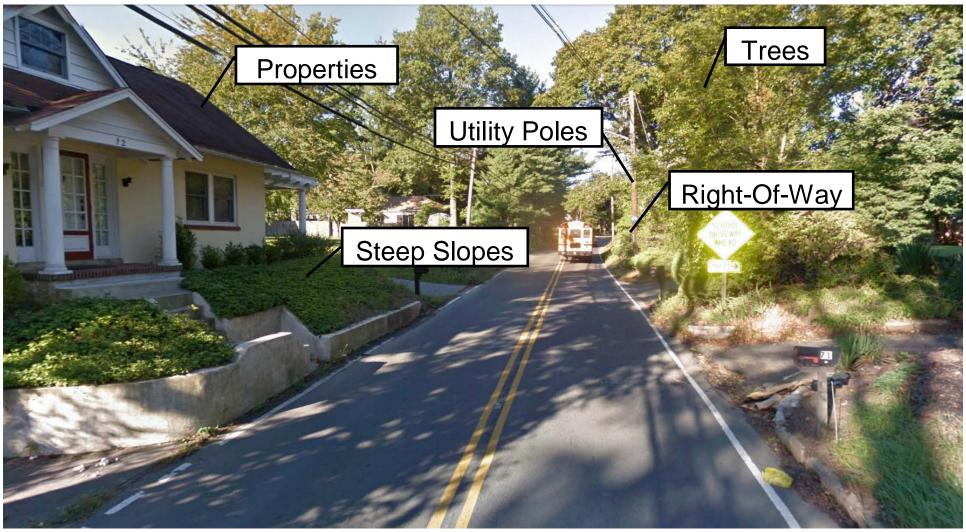
Study Area Constraints



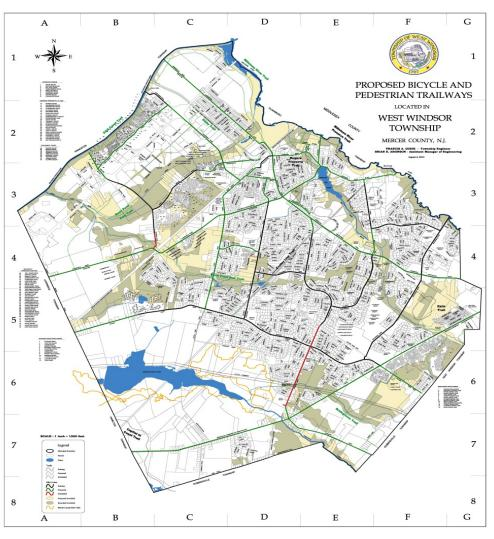
Environmental Constraints



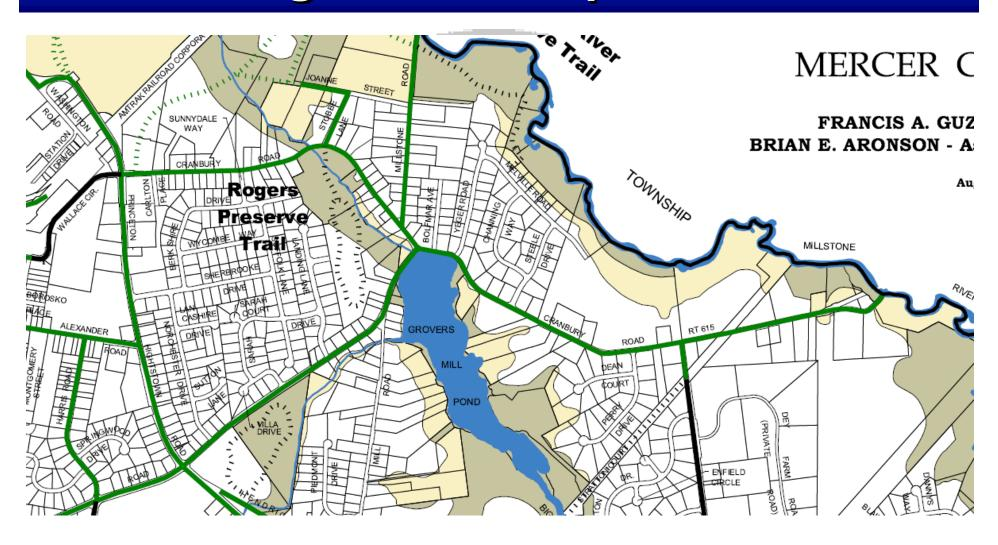
Study Area Constraints



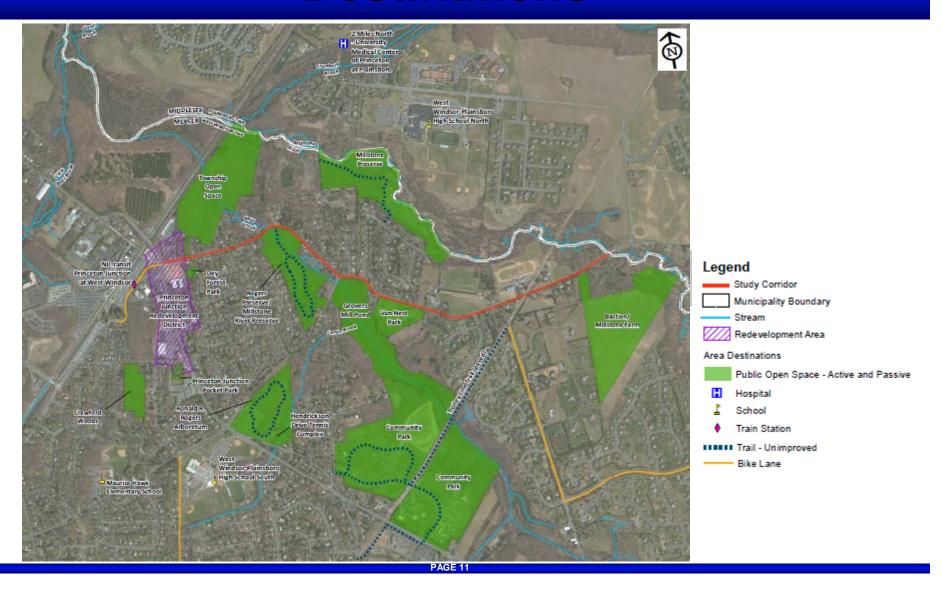
Existing Planned Improvements




Existing Planned Improvements



Destinations

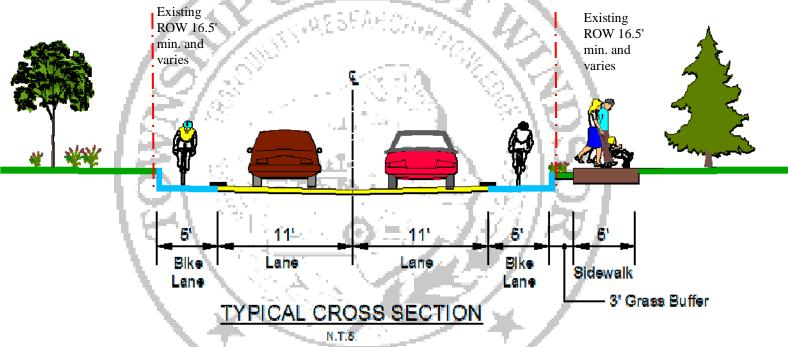





- 2-11' wide travel lanes
- 5' wide single bike lane northbound
- 5' wide sidewalk southbound



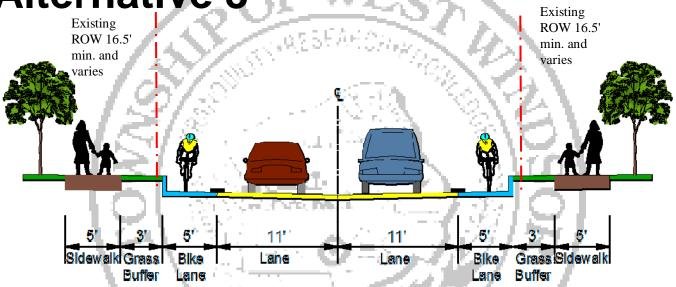




- 2-11' wide travel lanes
- 5' wide bike lanes on both sides
- 5' wide sidewalk on one side
- 3' wide grass buffer between sidewalk and edge of pavement



Alternative 3



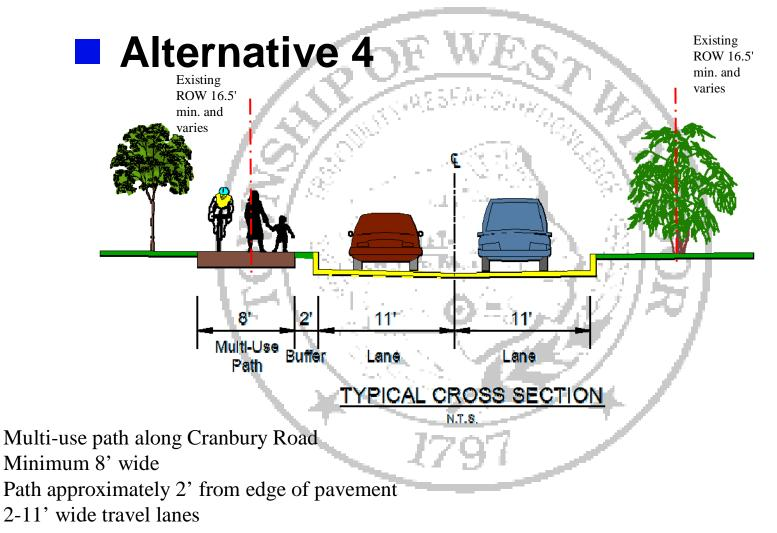
TYPICAL CROSS SECTION

N. L.&

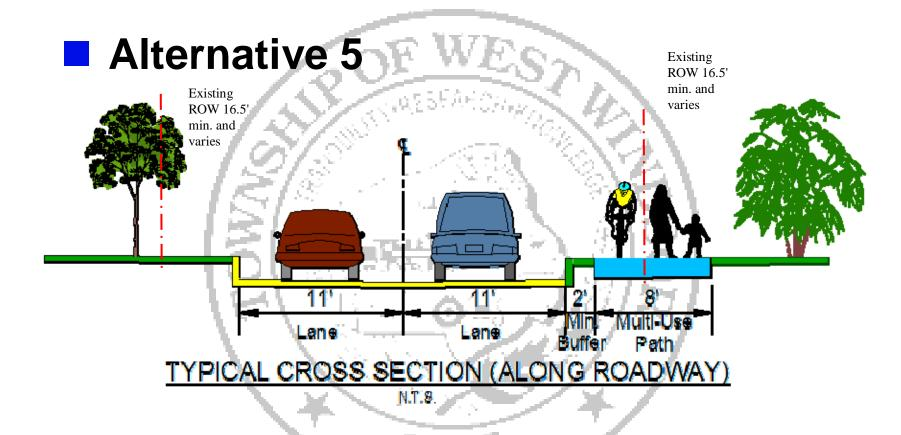
- 2-11' wide travel lanes
- 5' wide bike lanes on both sides
- 5' wide sidewalk on both sides
- 3' wide grass buffers



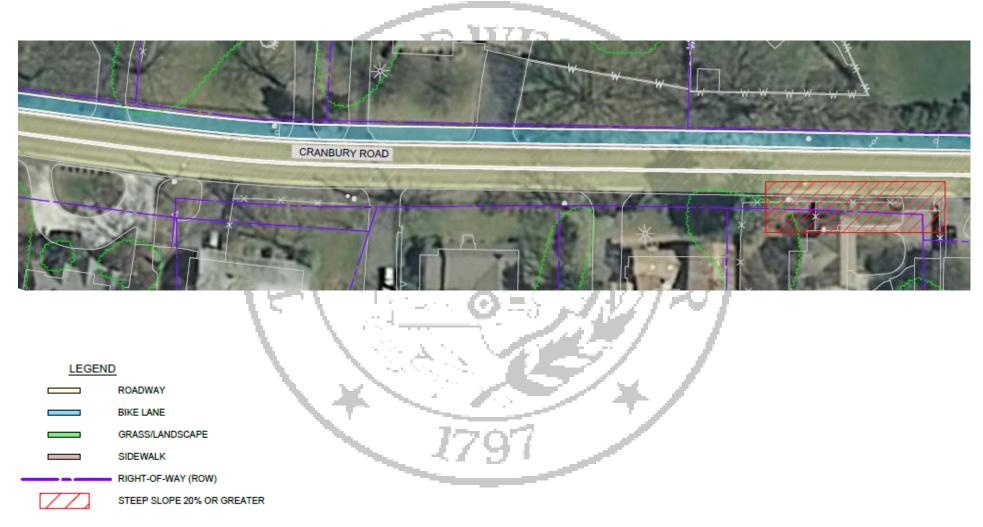








Off-road multi-use path separate from Cranbury Road by more than 2' Beyond expected right-of-way (ROW) limits
Minimal utility relocations and loss of mature trees



Impacts

OR WEG.						
Utility Poles Impacted						
Alternative 1	Alternative 2	Alternative 3	Alternative 4	Alternative 5		
64	76	85	45	42		
	[<i>Æ</i> [8] →	1 1 1 1 1 1 1 1 1 1 1 1 1 1 1 1 1 1 1	\$\\S\\			

Trees Impacted					
Alternative 1	Alternative 2	Alternative 3	Alternative 4	Alternative 5	
39	77	145	22	22	

	Properties Affected					
Alternative 1 Alter		Alternative 2	Alternative 3	Alternative 4	Alternative 5	
	11	27	64	14	24	

Preliminary Unit Cost Estimates

		Alt No. 1	Alt No. 2	Alt No. 3	Alt No. 4	Alt No. 5
w/ Concrete Sidewalks	/3	\$14/LF	\$19/LF	\$24/LF	N/A	N/A
w/ Paved Sidewalks	CWC	\$12/LF	\$17/LF	\$20/LF	\$8 /LF	\$8 /LF

Unit Costs are based on proposed cross-sections only, and determined based on bid prices provided by West Windsor Township.

Unit Costs are provided for preliminary discussion purposes only and exclude costs for environmental permits, stormwater management, right-of-way acquisition, utility relocations, retaining walls, tree clearing, etc. as these are site-specific costs that can be determined based on a detailed review of a selected alternative.

Key Dates

End of August– Concept Alternatives Revised

- Mid September Public Meeting #3
- End of September Final Report Submitted

Questions

