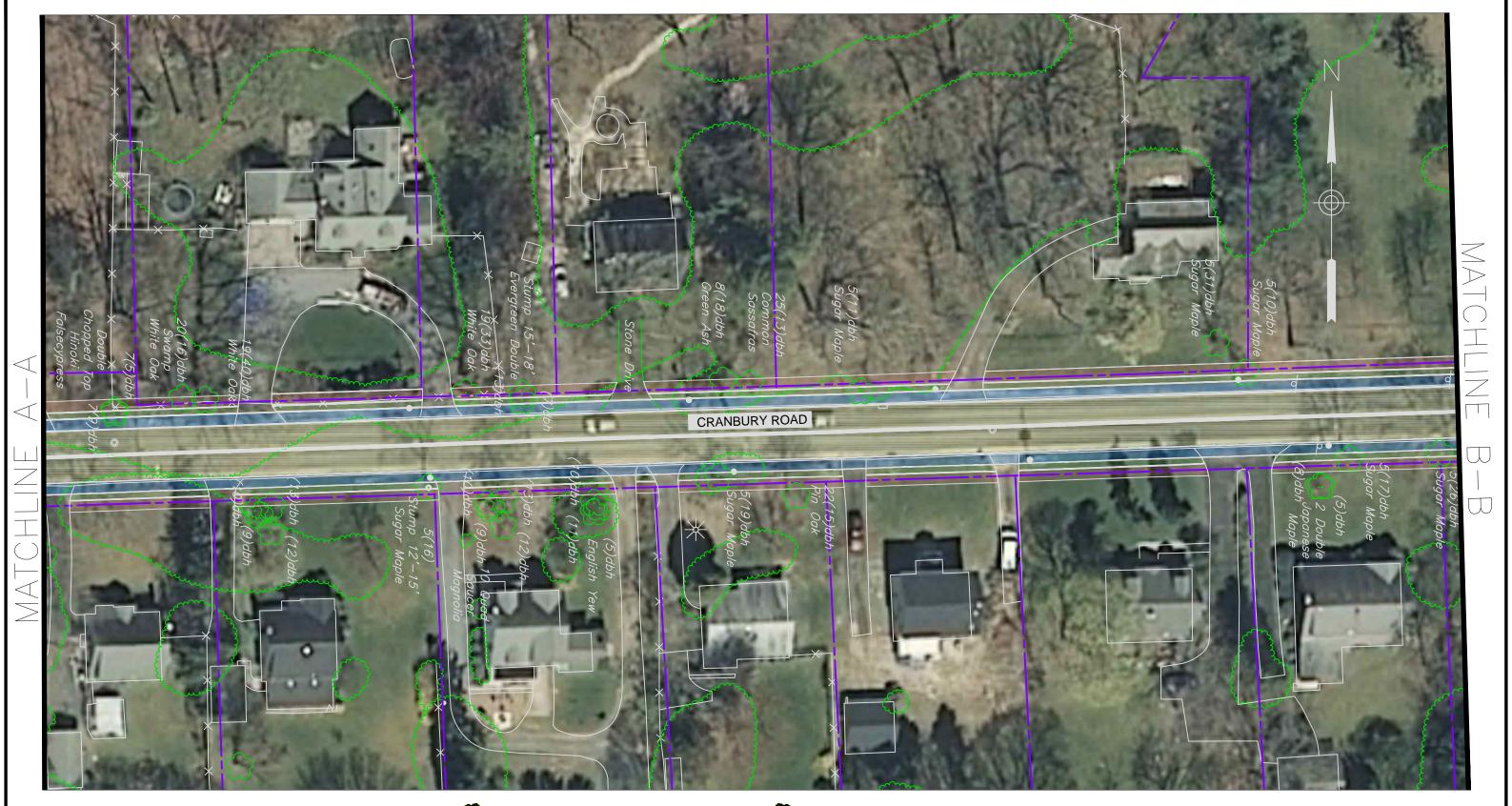
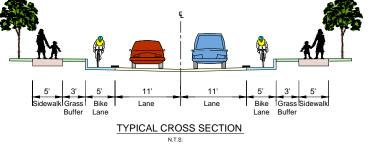


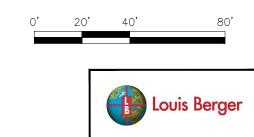
CRANBURY ROAD (CR 615) AREA BICYCLE AND PEDESTRIAN MOBILITY ALTERNATIVES

TOW	NSHIP	OF WEST WIN	DSOR, MERC	ER COUNI	IY, NJ
DES BY		DATE	SCALE	SHEE	T No.
CHKD BY		DATE	FLD.WK. BY		
DRAWN BY		DATE	ВК	1	16
CHKD BY		DATE	APPD BY		



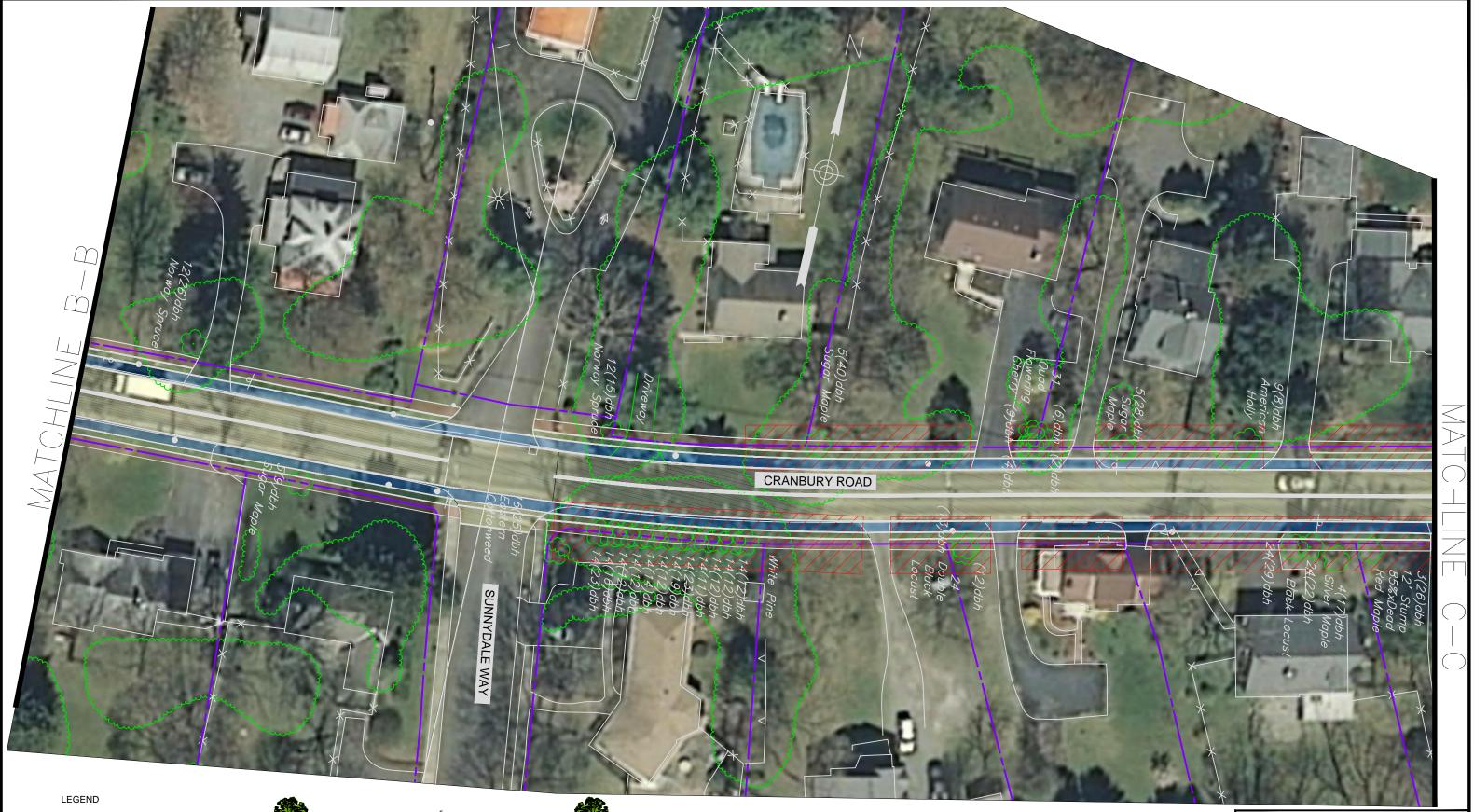
LEGEND ROADWAY BIKE LANE GRASS/LANDSCAPE SIDEWALK -----RIGHT-OF-WAY (ROW) STEEP SLOPE 20% OR GREATER



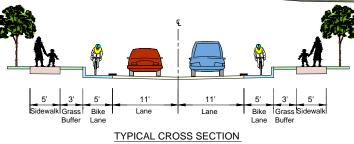


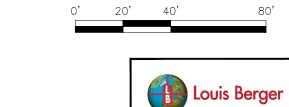
ALTERNATIVE 3

DES BY	DATE	SCALE		SHEE	ΓNo.
CHKD BY	DATE	FLD.WK. BY			
DRAWN BY	DATE	вк		2	16
CHKD BY	DATE	APPD BY			

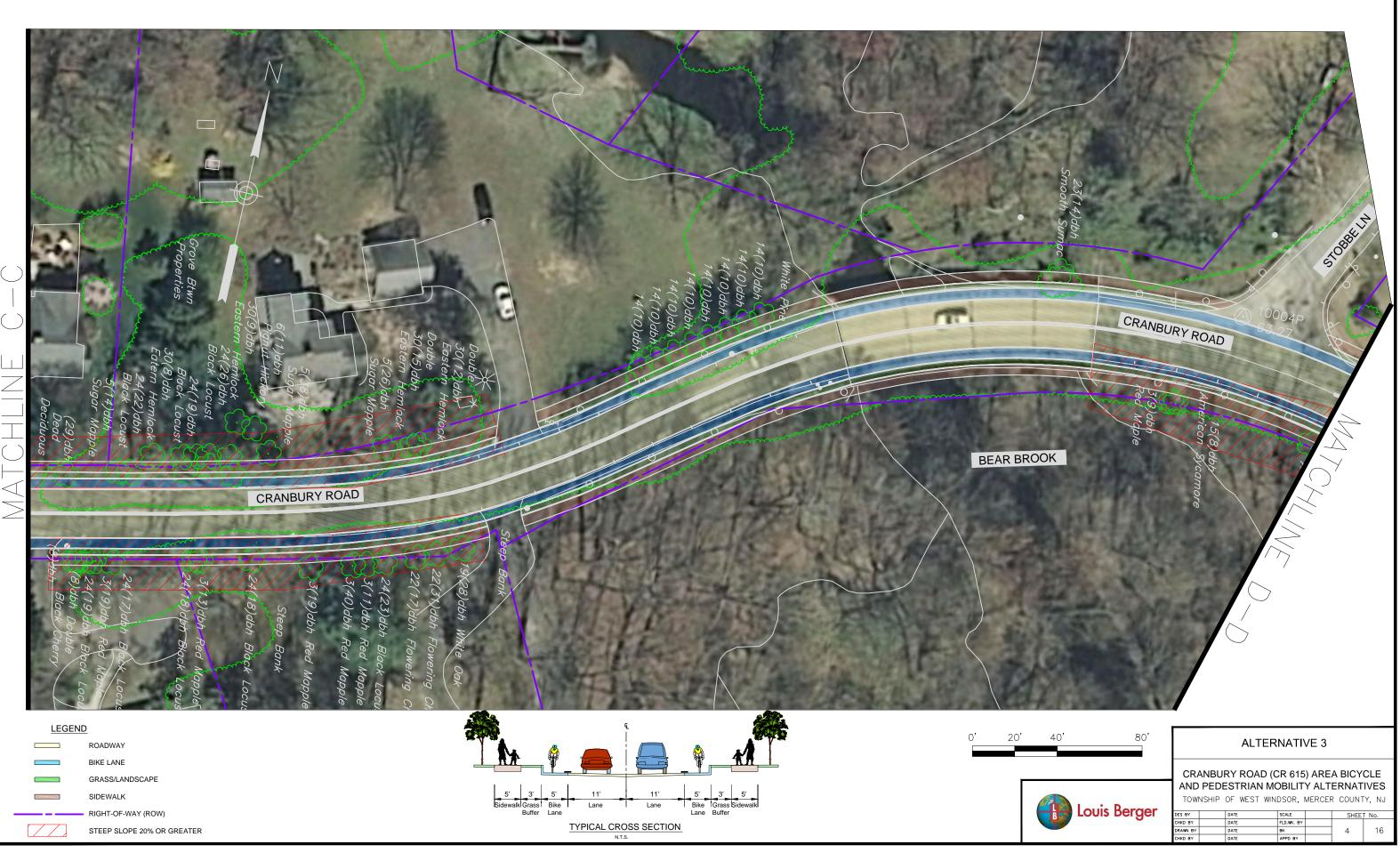




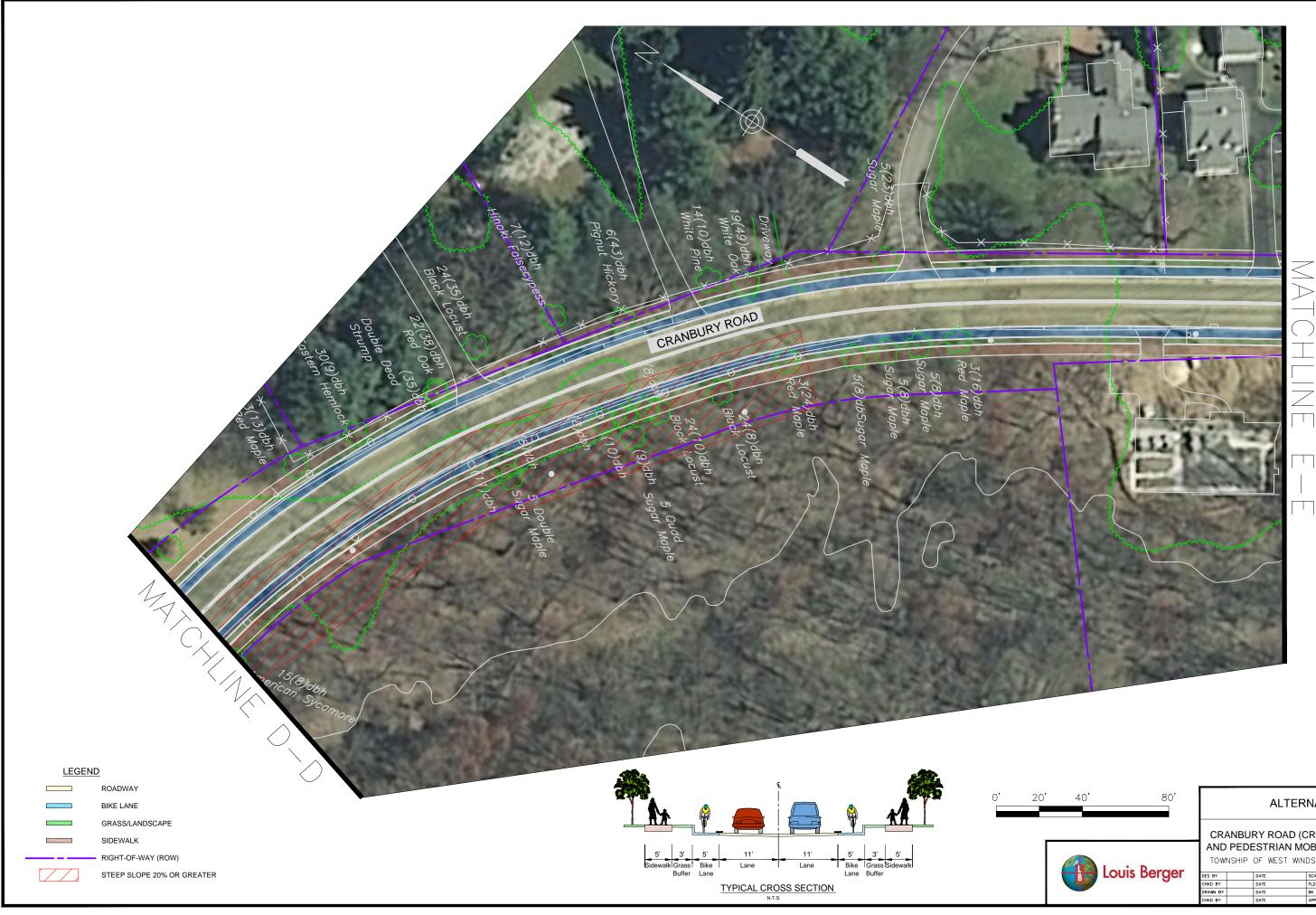




DES BY	DATE	SCALE	SHEE	ΓNo.
CHKD BY	DATE	FLD.WK. BY		
DRAWN BY	DATE	BK	1 3	16
CHKD BY	DATE	APPD BY		



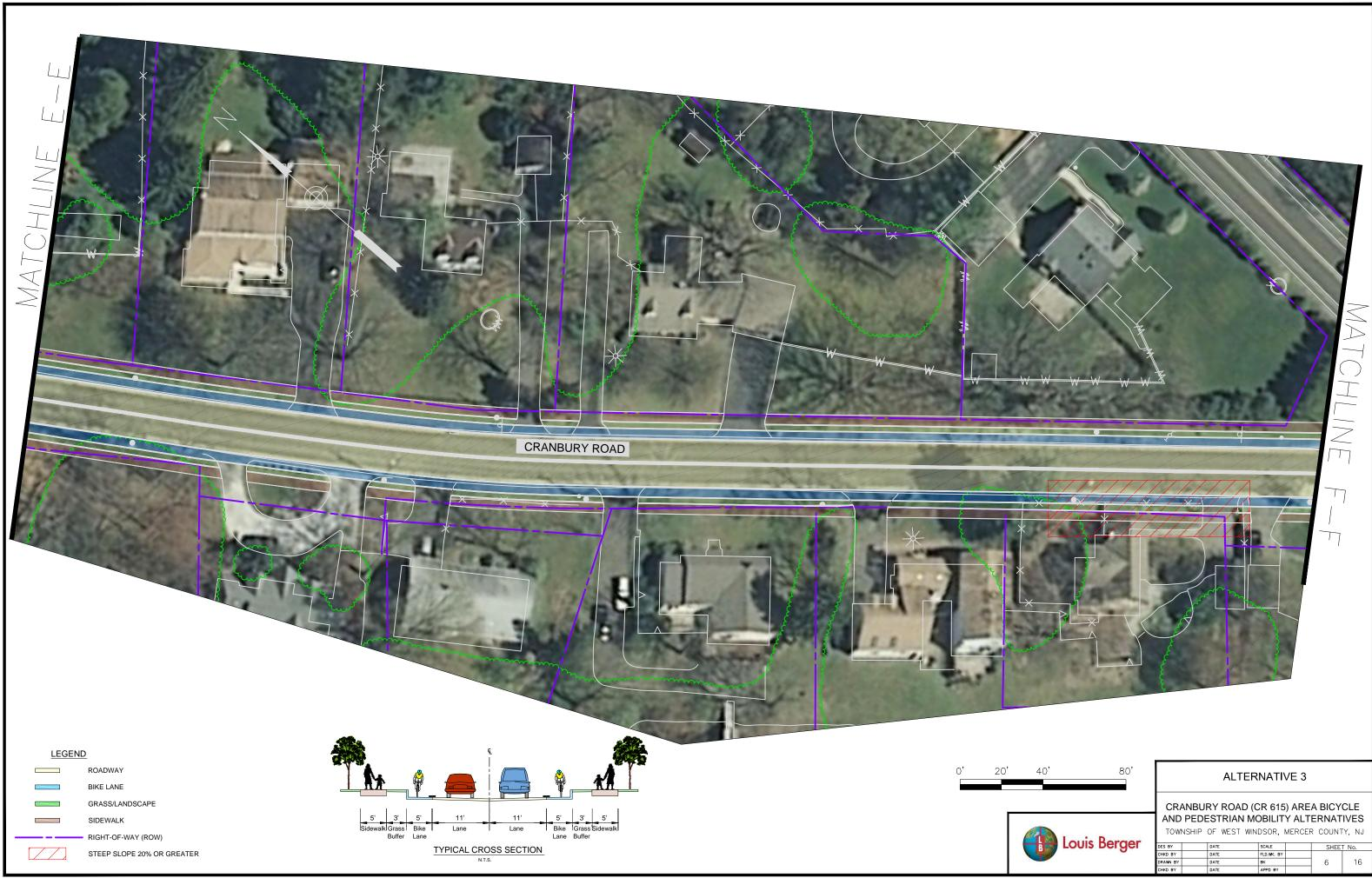
DES BY	DATE	SCALE		SHEE	ΓNo.
CHKD BY	DATE	FLD.WK. BY		4	16
DRAWN BY	DATE	BK			
CHKD BY	DATE	APPD BY			



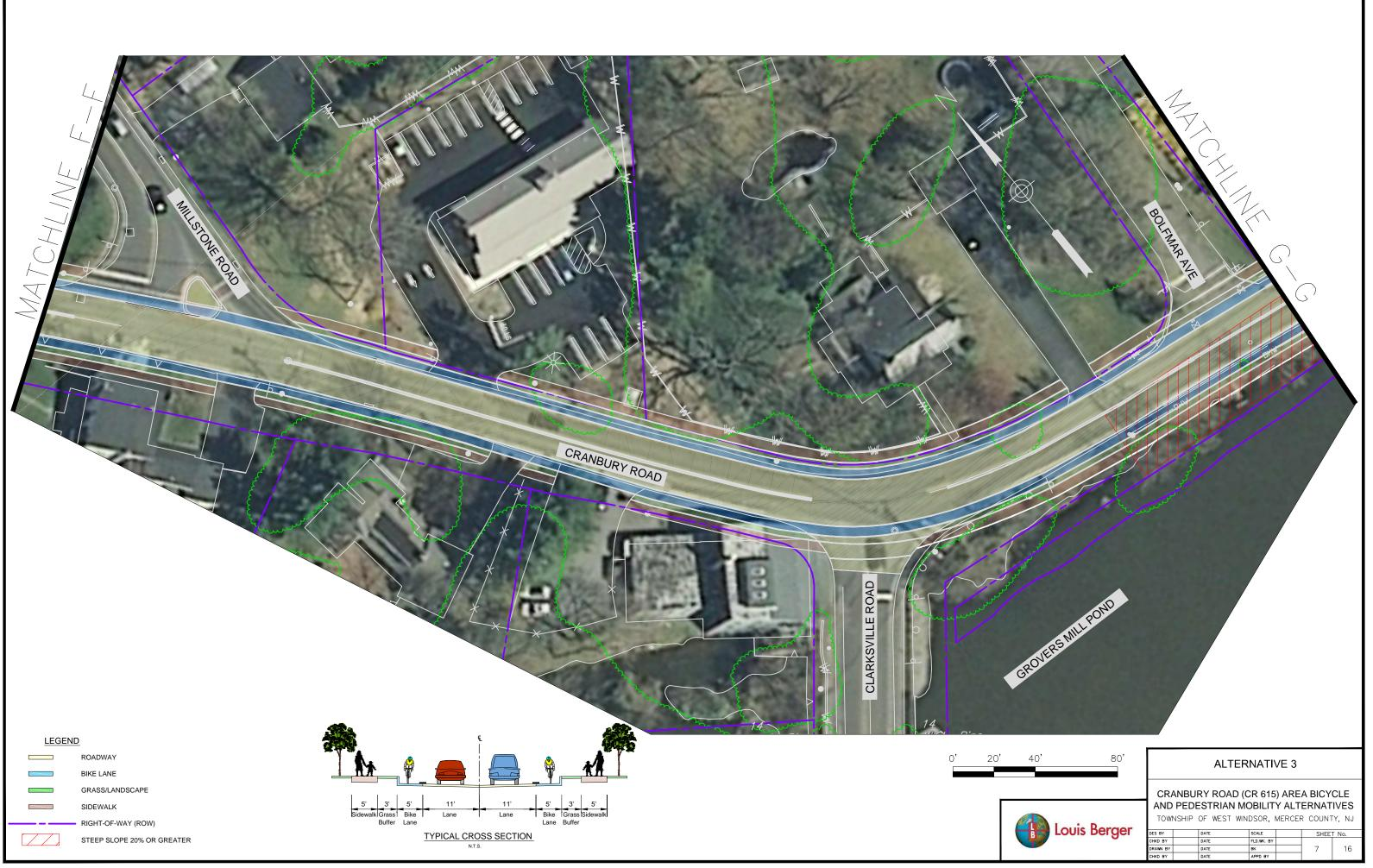
CRANBURY ROAD (CR 615) AREA BICYCLE AND PEDESTRIAN MOBILITY ALTERNATIVES

TOWNSHIP OF WEST WINDSOR, MERCER COUNTY, NJ

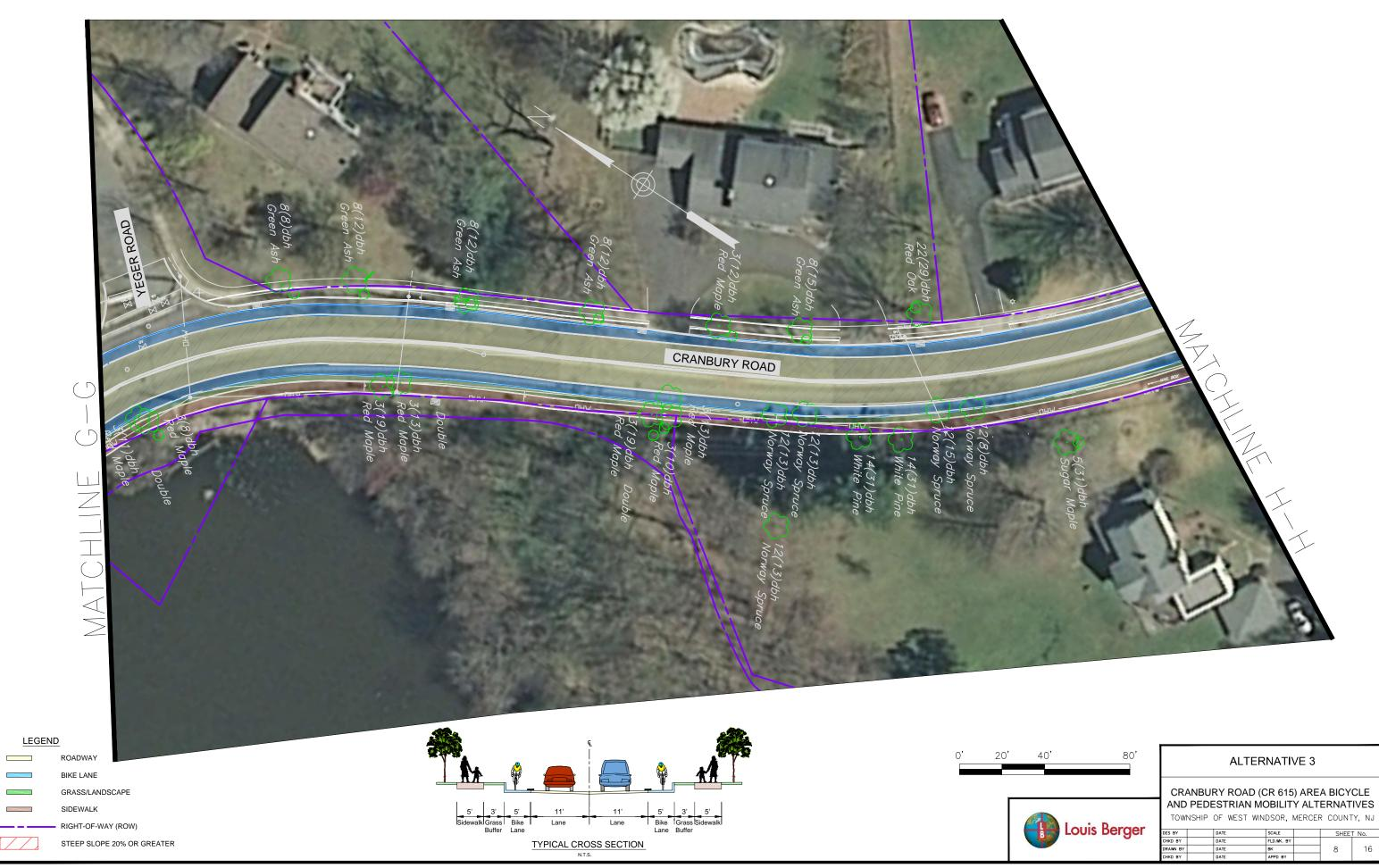
		,			,
DES BY	DATE	SCALE		SHEE	ΓNo.
CHKD BY	DATE	FLD.WK. BY			
DRAWN BY	DATE	вк		5	16
CHKD BY	DATE	APPD BY			



DES BY	DATE	SCALE		SHEE	ΓNo.
CHKD BY	DATE	FLD.WK. BY		6	16
DRAWN BY	DATE	BK			
CHKD BY	DATE	APPD BY			



DES BY	DATE	SCALE	SHEE	T No.
CHKD BY	DATE	FLD.WK. BY		
DRAWN BY	DATE	BK	7	16
CHKD BY	DATE	APPD BY		



DES BY	DATE	SCALE		SHEE	ΓNo.
CHKD BY	DATE	FLD.WK. BY		8	16
DRAWN BY	DATE	BK			
CHKD BY	DATE	APPD BY			

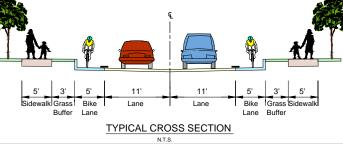


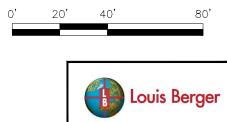


 $\overline{}$



STEEP SLOPE 20% OR GREATER

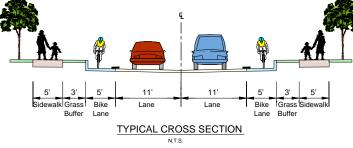


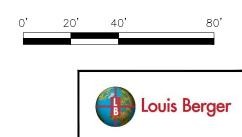


DES BY	DATE	SCALE		SHEE	T No.
CHKD BY	DATE	FLD.WK. BY			
DRAWN BY	DATE	BK		9	16
CHKD BY	DATE	APPD BY			





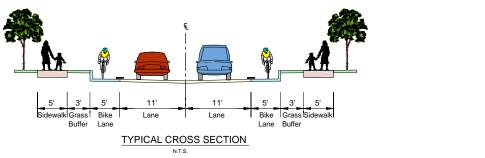


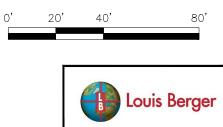


DES BY	DATE	SCALE		SHEE	T No.
CHKD BY	DATE	FLD.WK. BY		10	16
DRAWN BY	DATE	вк			
CHKD BY	DATE	APPD BY			

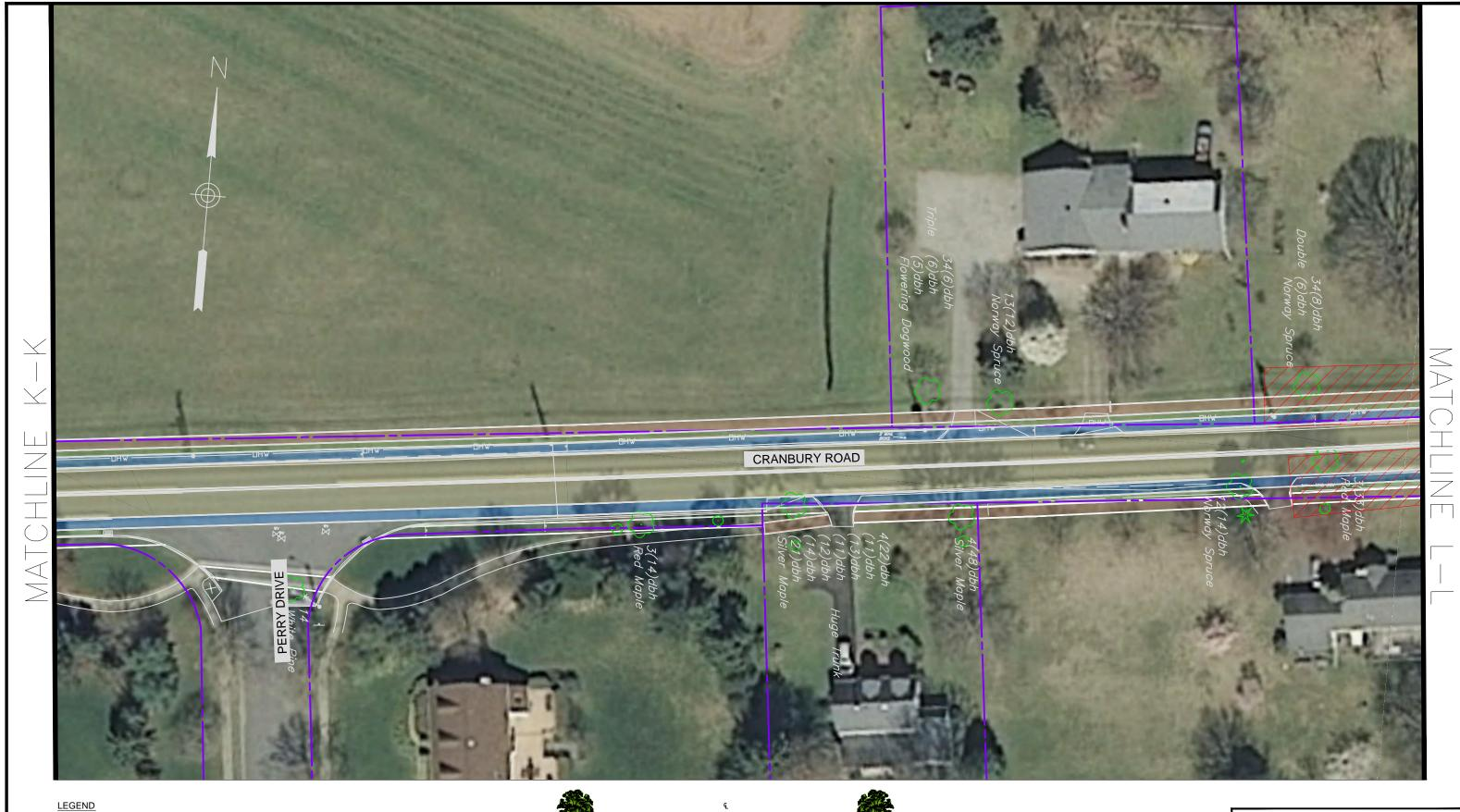




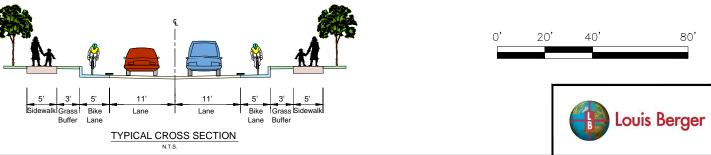




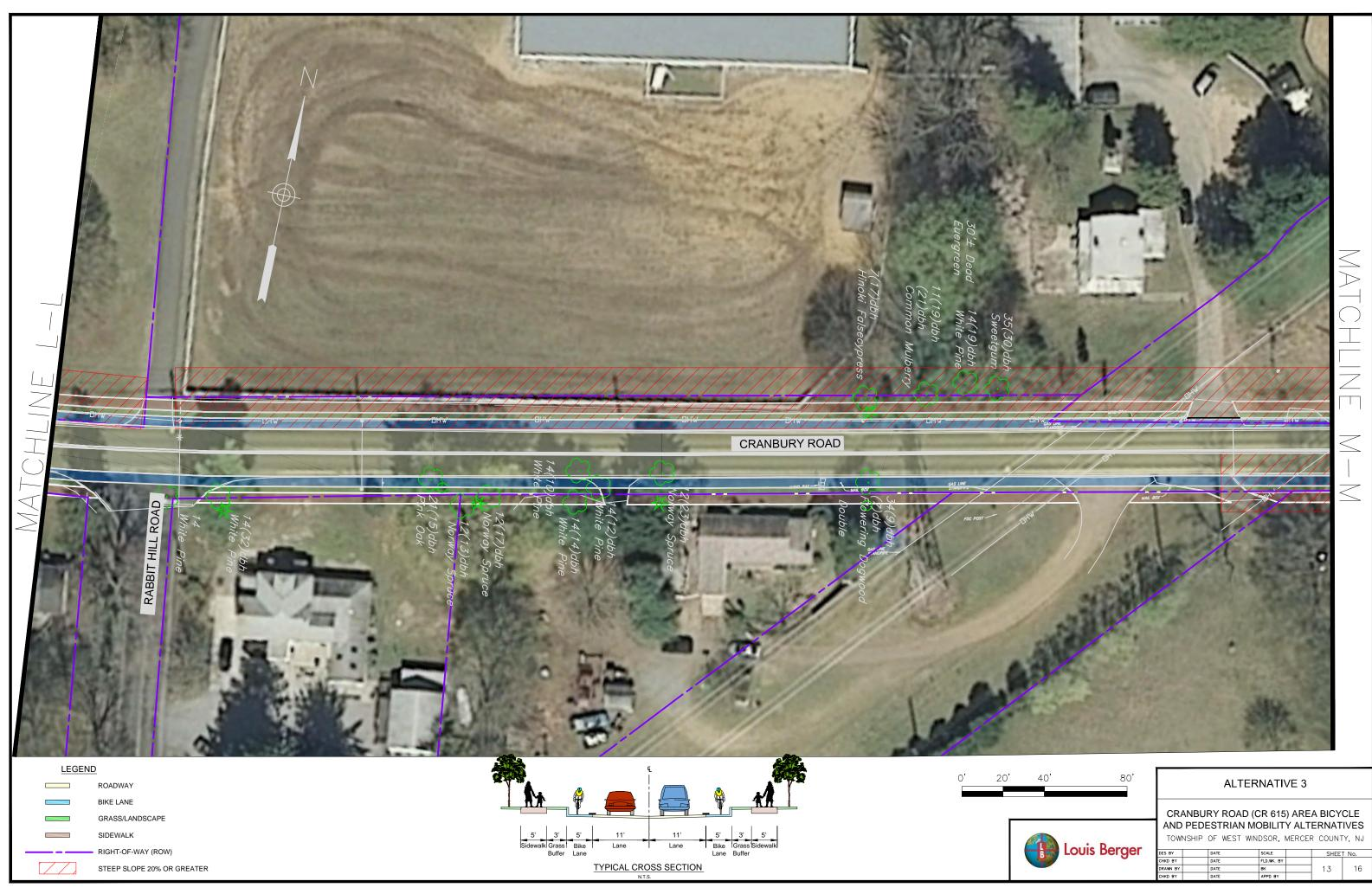
DES BY	DATE	SCALE		SHEE	T No.
CHKD BY	DATE FLD.WK. BY				
DRAWN BY	DATE	вк		11	16
CHKD BY	DATE	APPD BY			
CHKD BY	DATE	APPD BY			



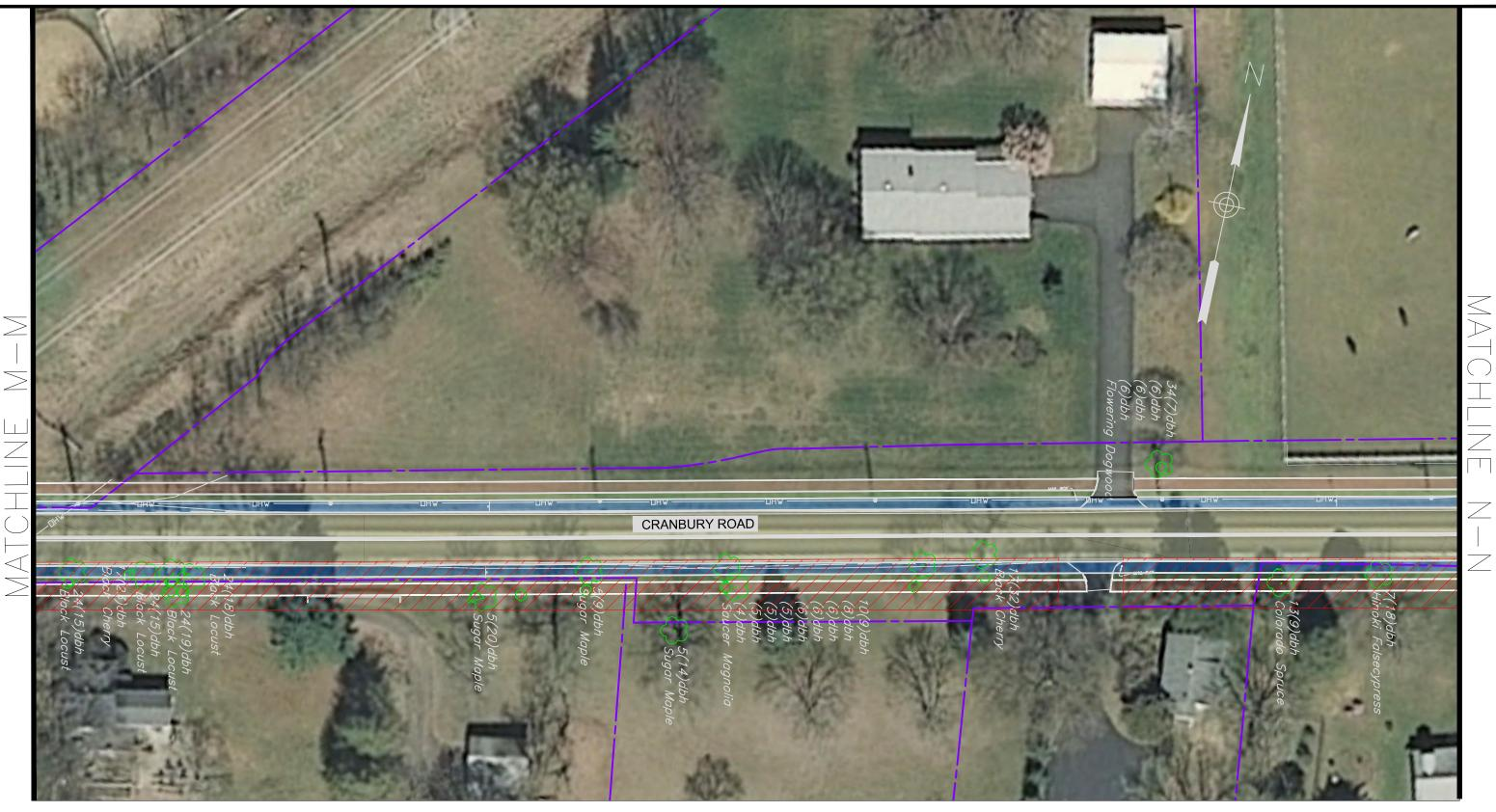




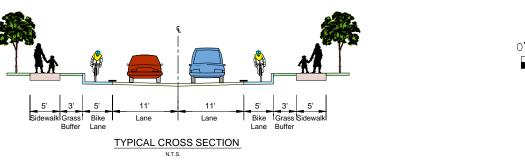
DES BY	DATE	SCALE		SHEE	ΓNo.
CHKD BY	DATE	FLD.WK. BY			
DRAWN BY	DATE	BK		12	16
CHKD BY	DATE	APPD BY			




DES BY	DATE	SCALE		SHEE	T No.	
CHKD BY	DATE	FLD.WK. BY		13	16	
DRAWN BY	DATE	вк				
CHKD BY	DATE	APPD BY				







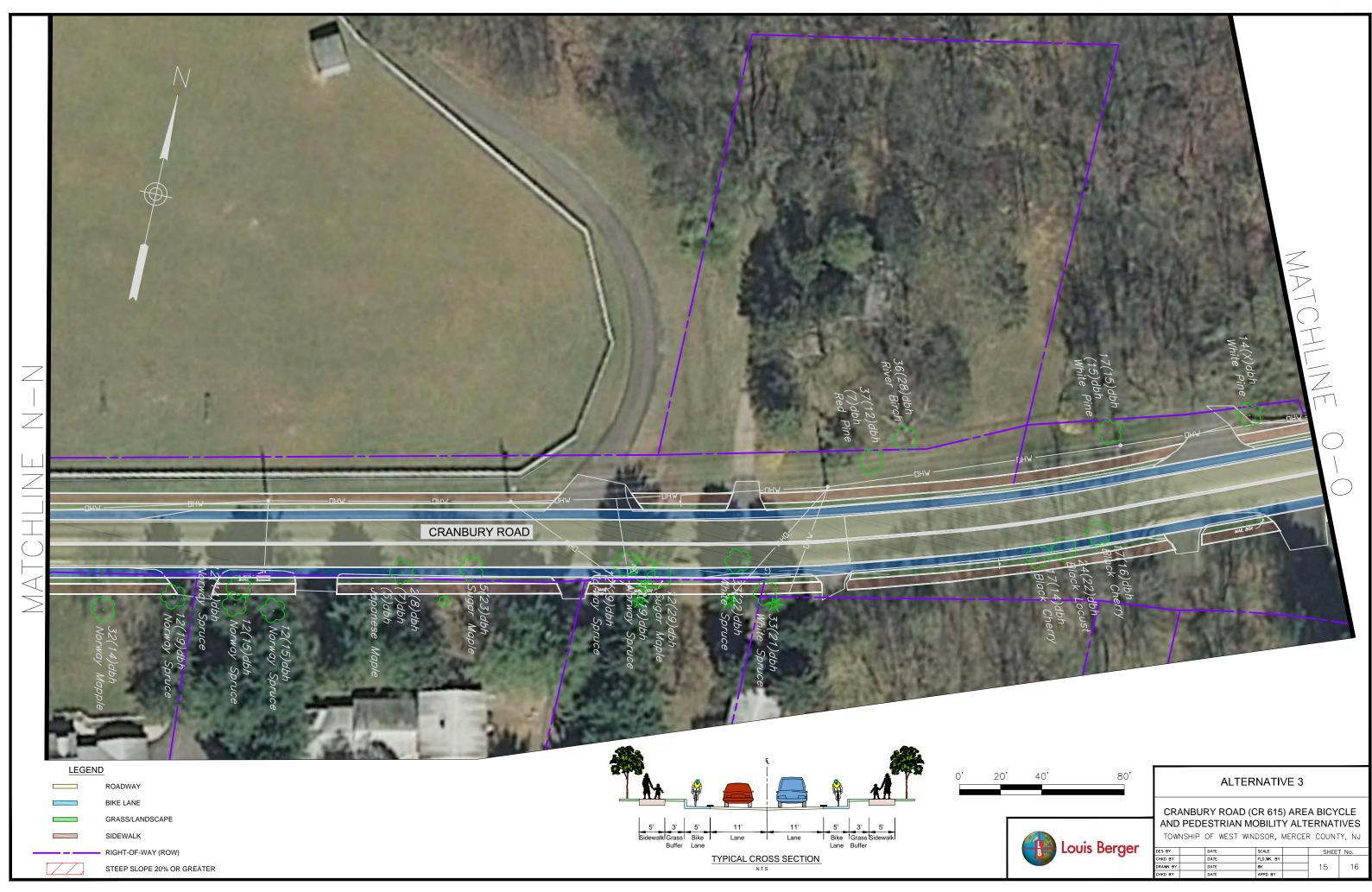
 $\overline{}$ \leq \angle ____ (\leq



20'

ALTERNATIVE 3

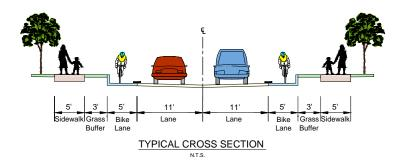
DES BY	DATE	SCALE	SHEE	T No.	
CHKD BY	DATE	FLD.WK. BY		16	
DRAWN BY	DATE	BK	14		
CHKD BY	DATE	APPD BY			

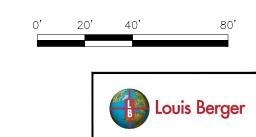


DES BY	DATE	SCALE		SHEE	T No.	
CHKD BY	DATE	FLD.WK. BY		15	16	
DRAWN BY	DATE	BK				
CHKD BY	DATE	APPD BY				









DES BY	DATE	SCALE		SHEE	T No.	
CHKD BY	DATE	FLD.WK. BY		16	16	
DRAWN BY	DATE	BK				
CHKD BY	DATE	APPD BY				